## Public Meeting

SD 52
From W Jct. of SD50 S 4.6 miles
Yankton County

P-PH 0052(08)332 PCN 05ET

Megan Steever
Road Design Engineer

June 6, 2019



## Meeting Purpose

- > Public involvement
- Project overview
  - Background information
  - Proposed project
  - Project schedule
- Gather input and comments



## **Project Location**



## **Background Information**

SD52

2008 & 2016

Chip Seal

Grading & Structures

1966





#### **Traffic**

- > 2018 Average Daily Traffic (ADT) = 1480
- > 2038 Projected ADT = 2010
- > 16.3% Average Truck Traffic



#### Crashes from 2014 to 2018


- 13 Reported crashes
  - o 10 Animal hits
- 1 Fatal crash
- 2 Injury crashes
- •Reported weighted crash rate = 2.25

#### Rural principal arterial

Statewide weighted crash rate = 1.45

crashes per million vehicle miles of travel

## Improvement Opportunities



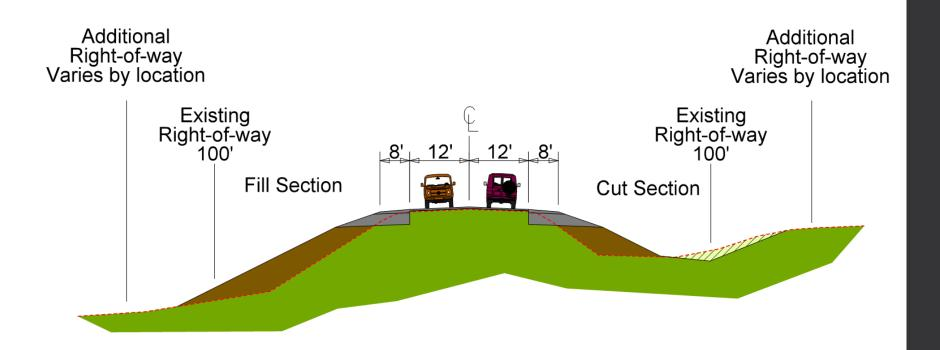


## Proposed Improvements

- Widen shoulders
- Upgrade guardrail
- Extend pipe
- Asphalt surfacing



## Proposed Highway



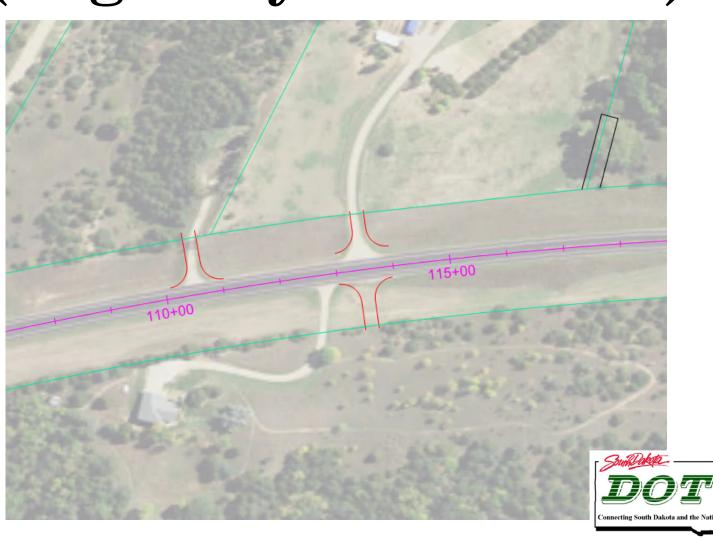


## Right of Way (ROW)

- ➤ Existing width 200 feet
- Purchase additional ROW
  - > Fill slopes and pipe outlets
- > Temporary easements as needed



# Access Management (Highway Entrances)



#### Encroachments

- ➤ Private property in the public ROW
- > Examples of encroachments
  - Signs
  - Private use (parking)
  - Landscaping items
- ➤ Owners of encroachments will be notified by the Yankton Area Office

## **Utility Coordination**

- > Some utilities relocated
- Landowners may be contacted
  - ➤ Bon Homme Yankton Electric
  - ➤ B-Y Water District
  - > Midcontinent Communications
  - >SDN Communications
  - ➤ CenturyLink



## **Utility Coordination**

- ➤ Any known private utilities?
  - Waterlines
  - Drain-fields
  - Septic tanks
  - Underground storage tanks
  - Underground power lines
- Utility permit required for any private utilities in ROW
- Contact SDDOT



## Environmental, Social & Economic Considerations

- ➤ National Environmental Policy Act (1969)
  - Social
  - Economic
  - Public involvement
  - Environmental
    - Section 4(f) parks and refuges
    - Section 106 historic properties & tribal
    - Wetlands
    - Threatened and endangered species
    - Contaminated materials



## **Environmental Coordination Status**

- > Lewis and Clark Recreation Area
  - ➤ GF&P and FHWA coordination
- >Cultural resources survey
  - ➤ No known impacts in existing ROW
  - ➤ Upcoming survey of area outside ROW
- >Wetland impacts
  - ≥ less than 0.1 Ac
- > Endangered and threatened species:
  - > Several Species Identified
  - ➤ Preliminary No effect USFWS



## Traffic Impacts

- Traffic maintained throughout project
- Anticipated slower traffic expect delays
- 1 lane with pilot car flagger at work areas
- > Anticipate reopen to 2 lanes every night
- > Lewis and Clark Recreation Area to remain open



## Landowner Meetings

- Summer 2019
  - Will be contacted by SDDOT to schedule appointment
- > Your opportunity to:
  - Review impacts to your property
  - Discuss specific items
  - Provide input



#### Tentative Schedule

Landowner meetings Summer 2019

Final design Spring 2020

ROW acquisition process 2021

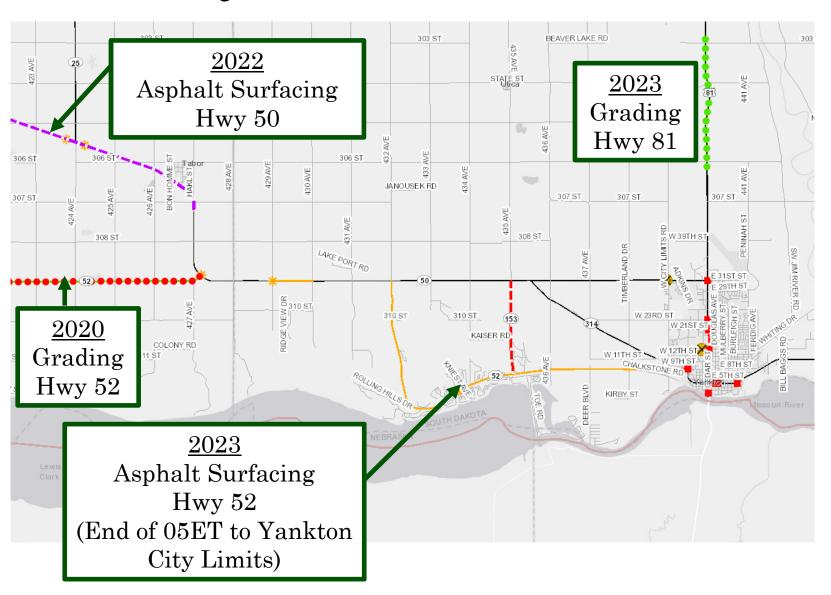
Construction 2023

Estimated total cost: \$4.3 million

Final surfacing is planned for 2024



## Projects in the Area



## Public Meeting Survey

- >How did we do?
- Fill out a paper survey here

OR

> Complete survey online @

https://www.surveymonkey.com/r/SD DOT-Public-Meeting-Survey

## Questions or Comments

Please submit questions or comments by **June 20, 2019** to:

Megan Steever
South Dakota Department of Transportation
5316 W. 60<sup>th</sup> St. N.
Sioux Falls, SD 57107
Megan.Steever@state.sd.us

Public Meeting Information <a href="http://sddot.com/dot/publicmeetings/default.aspx">http://sddot.com/dot/publicmeetings/default.aspx</a>

