# **Public Meeting**

### IM 0909(92)387 PCN 06G8 I-90 Exit 387 And 463<sup>rd</sup> St – from Jeffrey St to Diamond Trail Hartford, SD

Ben White, PE, LS

**HR Green Project Manager** 

Badlands National Park

Buffalo Gap National Grassland Stacy DuChene, PE SDDOT Project Manager

**September 14, 2021** 



### **Purpose of the Meeting**

Involve the Public in the Design Process

> Provide a Project Overview

- Background Information
- Proposed Project
- Project Schedule

### Gather Input and Comments





### **Project Limits**



### **Background Information**

Bridge is nearing the end of its service life

Bridge has been struck by overheight loads on I-90

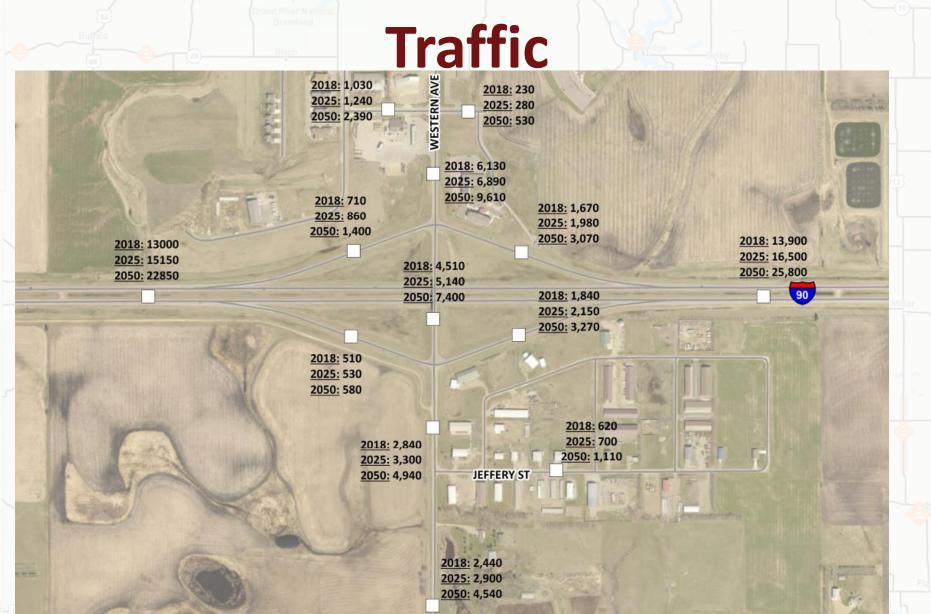
New bridge will accommodate pedestrians

#### Interchange and Environmental Study completed (2018 – 2020)



#### **Standard Diamond Interchange Selected**





#### Approximately 8.6% Average Truck Traffic





# **Crash History**

### Western Avenue and I-90 Ramp Terminals

#### 261st Street to Mickelson Road

-22 Total Crashes (6 with injuries or possible injuries)

-10 Angle -6 Rear-End -4 Single-Vehicle -2 Sideswipe I-90 Eastbound Ramp Terminal Intersection -4 Crashes (1 with injuries)

-2 Angle -1 Rear-End -1 Single-Vehicle I-90 Westbound Ramp Terminal Intersection -4 Crashes (1 with possible injuries)

-3 Rear-End -1 Sideswipe





20

Valentine

### **Proposed Improvements**

**New Entrance/Exit Ramps** 

Bridge Replacement with Pedestrian Accommodations

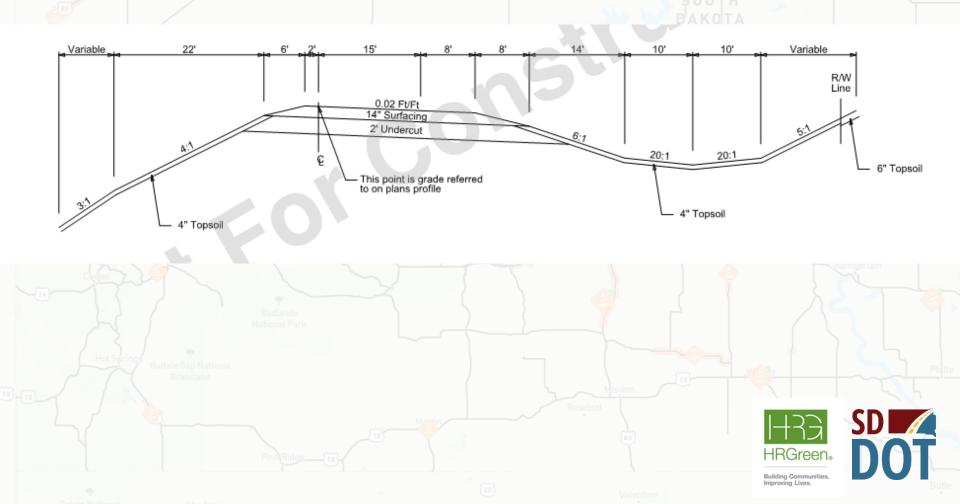
Reconstruct Western Avenue from south of Jeffrey to Diamond Trail

**City of Hartford anticipates reconstructing Western from Diamond Trail to Mickelson Rd** 

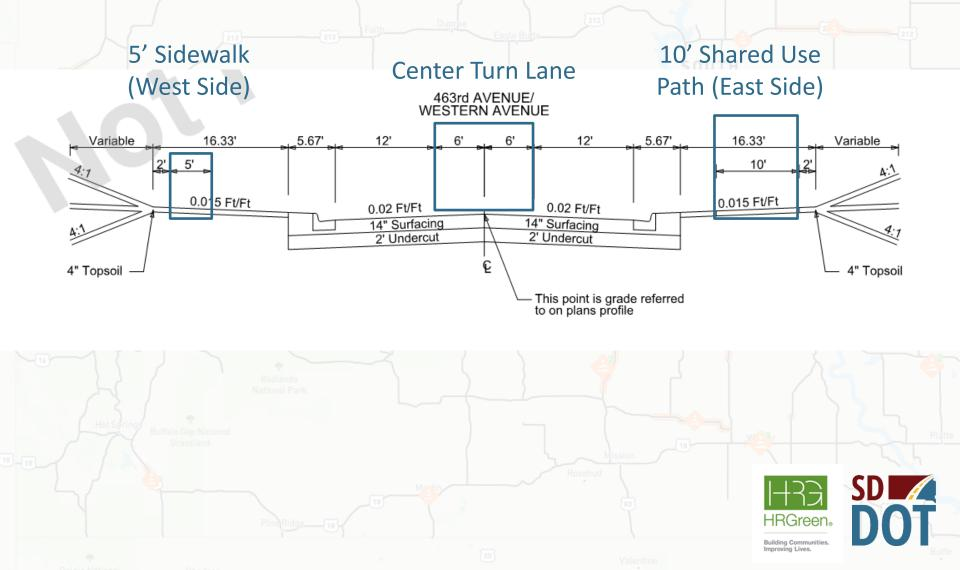
### Interchange Lighting



### Interchange Ramps



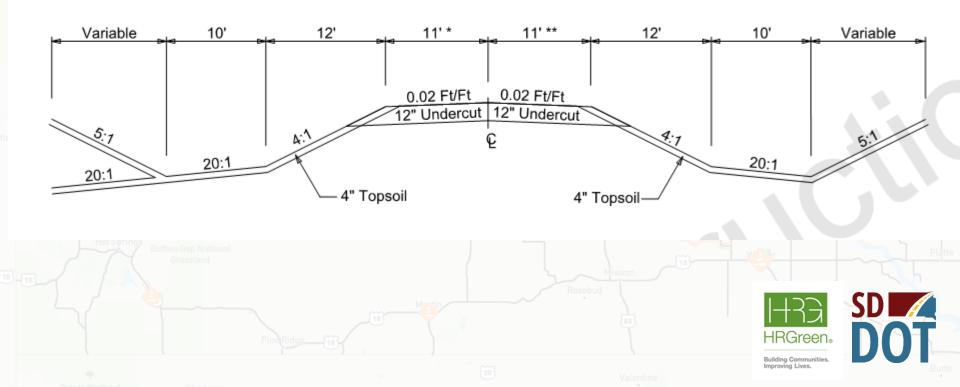
### Western Avenue / 463<sup>rd</sup> Avenue



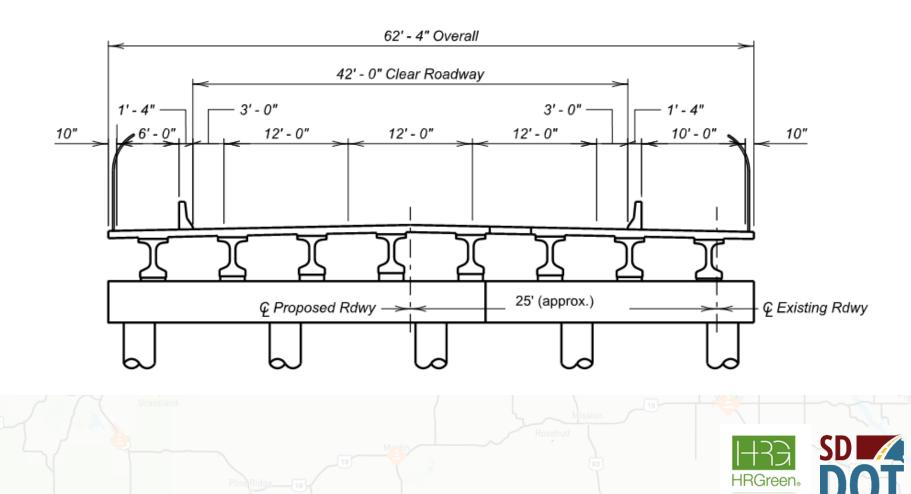
### Frontage Road – SW Quadrant of Interchange

FRONTAGE ROAD

6+25 to 6+50 13+00 to 28+00



Bridge



Building Communities Improving Lives.

Butt

### **Access Management**

### Manage location and number of access points

Provide safe, efficient access to streets and highways Relocating, combining and eliminating access points





# **Right of Way (ROW)**

#### **Existing Width varies**

#### Purchase additional ROW as needed

#### **Temporary Easements as needed for construction**



### **Encroachments**



# **Utility Coordination**

Some Utilities may need to be relocated

Utility Companies negotiate easements with landowners (if necessary) East River Electric Power Coop MidAmerican Energy Sioux Valley Energy Minnehaha Community Water SDN Communications Golden West Communications City of Hartford





# Environmental, Social and Economic Concerns

This project is being developed in accordance with applicable State and Federal environmental regulations.

- National Environmental Policy Act of 1969 (NEPA), as amended.
- Section 106 of the National Historic
  Preservation Act (No historic or archaeological sites will be impacted by the project)





# Environmental, Social and Economic Concerns

 Section 404 of the Clean Water Act (Wetlands impacted by the project will be mitigated)

 Section 4(f) of the USDOT Transportation Act of 1966 (No permanent impacts to Section 4(f)

**Resources**)





# Environmental, Social and Economic Concerns

Section 7 of the Endangered Species Act
 The U.S. Fish and Wildlife Service will review the project
 to determine if it will impact the following species that
 are known to occur in Minnehaha County:

Mammals: Northern Long-Eared Bat

No impacts are anticipated to these species by the project.





# **Construction Traffic Control**

### 1 Year Project Anticipated to Begin in 2025

Traffic to be maintained across I-90 throughout construction

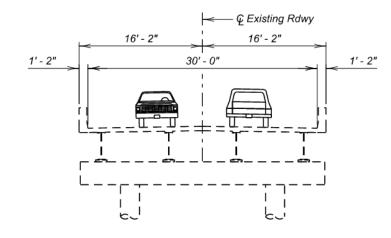
Ramps on West Side Anticipated to be Closed During Construction.

Temporary Ramps Anticipated to be installed for Ramps on East Side. Partial Closures will be necessary.

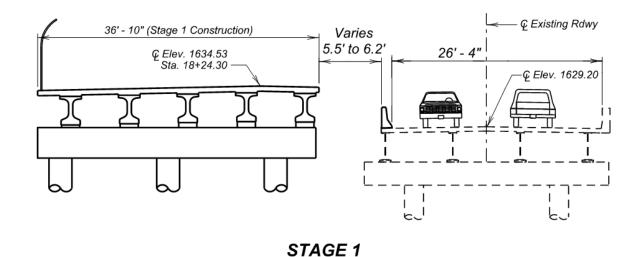


SD

**Construction Phasing** 



**EXISTING BRIDGE SECTION** 

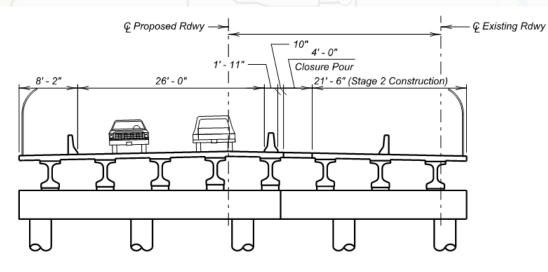




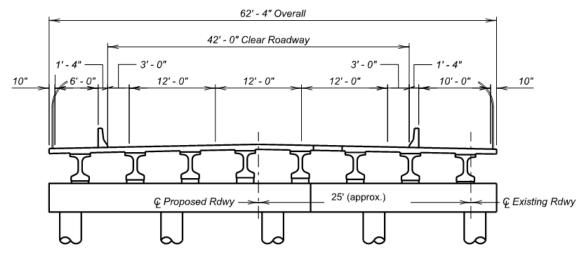
1.0

)

### **Construction Phasing**



STAGE 2



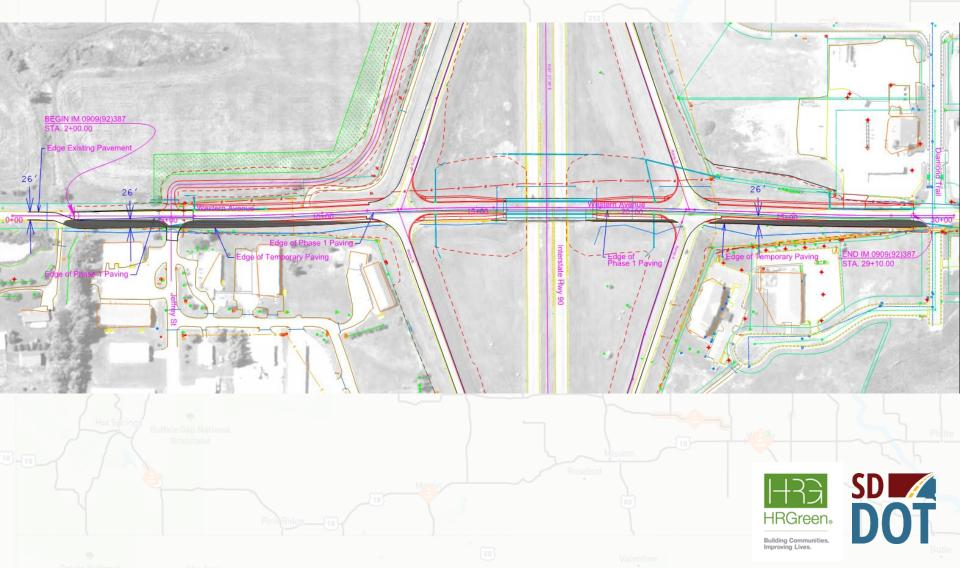
COMPLETED BRIDGE SECTION



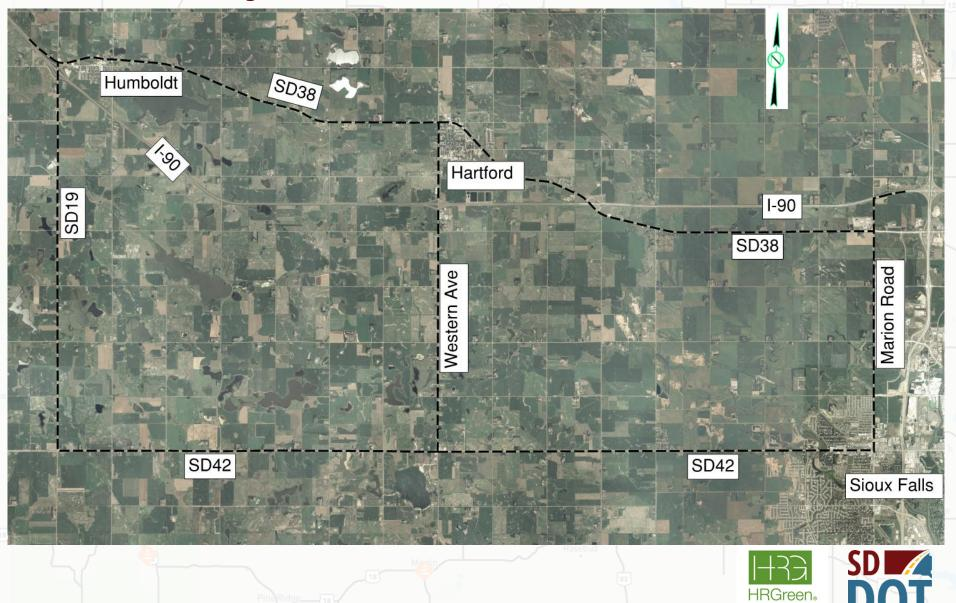
Building Communities. Improving Lives.

### **Construction Phasing**

### Western Ave Staging



### **Proposed Detour Routes**



Building Communities. Improving Lives.

# Landowner Meetings

### Landowners adjacent to the project will be contacted individually by SDDOT to schedule a meeting (December of 2021)

### **Discussion Items:**

- Driveway locations/widths
- Sidewalk and Curb Ramps
- Fences
- Drainage
- Trees

Temporary Easements or ROW acquisition





### **Tentative Project Schedule**

#### **Dependent on Federal Funding**



Improving L

# **Public Input**

Submit Questions and/or Comments:

# by: September 28, 2021

#### to:

Ben White, PE, LS HR Green 431 N Phillips Ave #400 Sioux Falls, SD 57104 <u>bwhite@hrgreen.com</u> 605-334-4499

Stacy DuChene, PE SDDOT 5316 W 60<sup>th</sup> St N Sioux Falls, SD 57107 <u>Stacy.DuChene@state.sd.us</u> 605-367-5680



Public Meeting Information can be found at: <u>https://dot.sd.gov/projects-studies/projects/public-meetings</u>

